




## Athens Riviera Coasts & Islets • Luxury Motor Yacht aventura II. Azimut 58

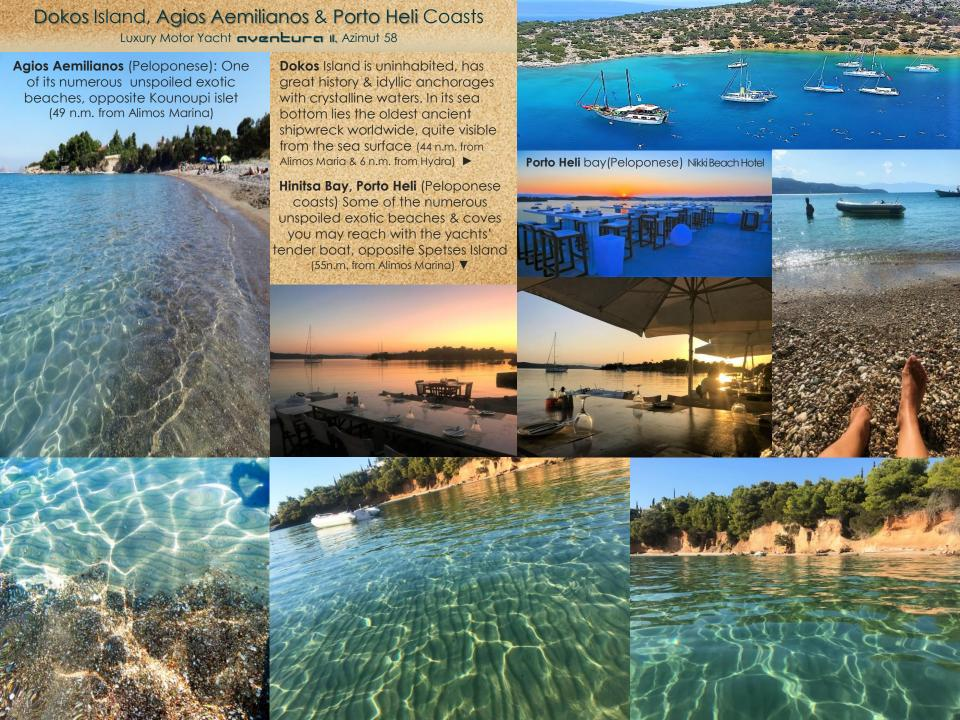


# Aegina, Moni & Agistri Islands, Saronic Gulf • Luxury Motor Yacht aventura II, Azimut 58









Spetses Island, Saronic Gulf

**Spetses** is cosmopolitan, yet car free, with unspoiled pine forests & beautiful beaches with emerald waters. Its picturesque traditional village-port offers many entertainment options (53 n.m. from Alimos Marina & 16 n.m. from Hydra)







#### ATHENS RIVIERA Islets & Coasts

	From	То	Nautical	CRUISING
			Miles	TIME
1	Alimos Marina	Katramonissi islet (Voula)	5	<b>12</b> min
2	Alimos Marina	Vouliagmeni (Athens coasts)	8	<b>25</b> min
3	Alimos Marina	Fleves Islet (Vouliagmeni)	10	<b>30</b> min
4	Alimos Marina	Cape Sounio (Attica coasts)	24	1hr +10 m

#### SARONIC GULF

48.000			A STATE OF THE STA	
5	Alimos Marina	Aegina -Town	18	<b>50</b> min
6	Alimos Marina	Aegina (Perdika) / Moni Islet	22	1 hr+5m
7	Alimos Marina	Agistri , Aponissos	24	1 hr+10m
8	Aegina Town	Agistri (Aponissos)	7	<b>20</b> min
9	Alimos Marina	Poros Town)	30	1.5 hrs
10	Aegina – Perdika	Poros Town	12	35 min
11	Poros Town	Tselevinia Islets	6	15 min
12	Alimos Marina	Hydra Town	38	1 hr+50m
13	Poros - Town	Hydra Town	12	<b>35</b> min
14	Alimos Marina	Dokos (main bay)	44	2 hrs+10m
15	Hydra Town	Dokos (main bay)	6	<b>15</b> min
16	Alimos Marina	Kounoupi Islet / Ag. Aemilianos	50	<b>2.5</b> hrs
17	Hydra Town	Kounoupi Islet / Ag. Aemilianos	14	<b>40</b> min
18	Kounoupi -Ag. Aemi	Spetses Town	5	<b>12</b> min
19	Alimos Marina	Spetses Town	53	2 hrs +40m
20	Hydra Town	Spetses Town	16	<b>45</b> min
21	Alimos Marina	Porto Heli	55	2 hr+40m
22	Spetses Town	Porto Heli	4	<b>12</b> min
SCHOOL STREET	THE RESERVE THE PROPERTY OF THE PARTY OF THE		STATE OF THE PARTY	\$4.00m(0.00m) 19.00m(0.00m) 10.00m

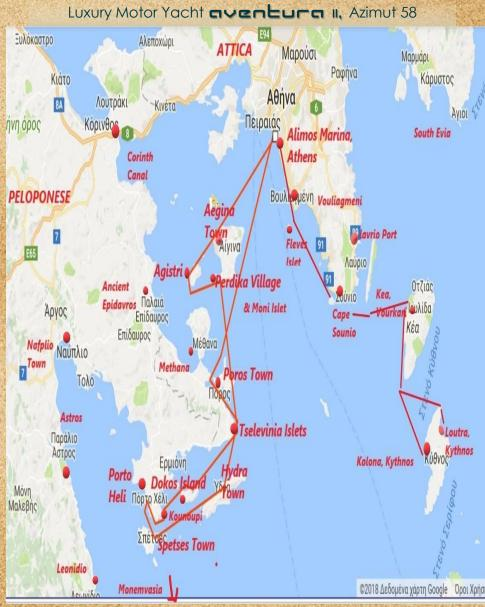
### CYCLADES (KEA & KYTHNOS)

23	Alimos Marina	Kea (Vourkari)	40	2 hrs
24	STORE WAS STRUCKED TO THE RESERVE OF THE	THE RESERVE OF THE PROPERTY OF	17	
SEEDS	Lavrio Port	Kea (Vourkari)	17	<b>50</b> min
25	Alimos Marina	Kythnos (Kolona)	46	2 hrs+20m
26	Lavrio Port	Kythnos (Kolona)	25	1hr+10m
27	Kea (Vourkari)	Kythnos (Kolona)	18	1hr+10m

#### NOTICES:

- Itineraries anchoring & cruising time to the above destinations are subject to weather conditions. Your Captain will advise you about the ideal litinerary & anchorages, based on the specific weather conditions,
- •Cruising time is roughly calculated, with an average economic speed. Yacht's speed & fuel consumption varies subject to weather conditions & load (nr of guests, fuel/water).
- Please consider that 15-30' average (subject to port/anchorage & weather conditions) might be needed for each mooring.

### **DISTANCES & CRUISING TIME**



© All rights reserved. Downloading or use of any part of this brochure is restricted without prior written consent of M/Y's aventura II owner or central agent, & without including this yacht's name & model on every page